# Instructions for Public Transportation and Parking near Arena Center Venues

Here are simple instructions for parking near the Arena Center venues and instructions how to use public transportation near the venues.

The instructions are made with latest possible information, but the tournament organizer is not responsible for possible changes. Make sure you always park according to traffic signs and have valid tickets when using public transportation.

Check the timetables and routes for public transportation from Journey Planner: <a href="https://www.reittiopas.fi/en">www.reittiopas.fi/en</a>



All timetables and routes on Helsinki Public Transportation (HSL) – <a href="www.hsl.fi">www.hsl.fi</a>
Instructions on telephone from Help Desk +358 9 4766 400 (HSL Help Desk open Mon-Fri 07:00 – 19:00, Sat –Sun 9:00 – 17:00 (0,98 euro/call.+ operator fee)

#### **Taxi Service**

Tel. +358 100 7300 (Taxicenter) or Tel. +358 100-7301 (to the nearest available Taxi)

## **Tournament office**

tel. +358 44 700 7066 (Mon-Fri 9 am -4 pm)





# Arena Center, Myllypuro

Address: Alakiventie 2, 00920 Helsinki

Telephone: 020 710 9901

#### Location

Arena is located in Myllypuro, right next to Kehä1 motorway and only 200 meters from the Myllypuro metro station. The Arena is easy to reach with public transportation (metro & bus) or car. The shopping center Itis is only 500 meter away from the Arena.

## **Public Transportation**

Metro to: The metro from City Centre heading to Mellunmäki

stops at Myllypuro station.

Metro from: The metro from Myllypuro station heading to

Ruoholahti takes you to Hakaniemi and City Centre

Bus to: The bus 92 from Itäkeskus stops next to the Arena at

Alakiventie. The P-train from the airport stops at Malmin asema. Take Bus 561 from Malmin asema

which stops at Kehä1 (Kukkaniityntie).

Bus from: The bus 92 from Alakiventie takes you to the shopping

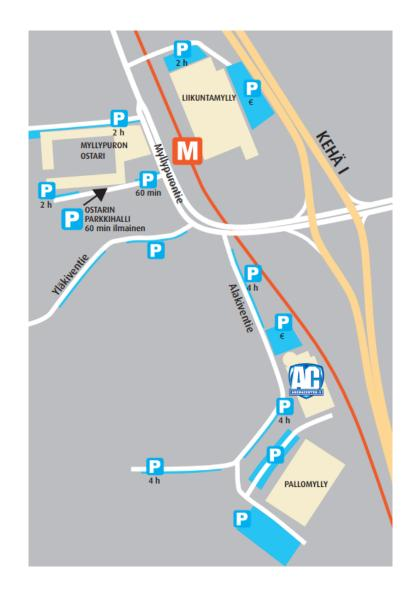
center Itis. Bus 561 from Kehä1 takes you to Malmin asema from which the I- or P-train takes you to the

Airport.

# **Parking**

There are many parking areas next to the Arena. Check the map for more information. Parking area for the buses is next to the Pallomylly.

This map is not an official guideline, so always check the traffic signs and park within the regulations.





# Arena Center, Hakaniemi

Address: Sörnäisten rantatie 6, 00530 Helsinki Tel. 020 710 9902

#### Location

Arena is located on the east side of the Hakaniemi market place. Use elevators to get in to the Arena. Excellent location allows great possibilities to use public transport. Nearest metro, tram and bus station is less than 100 meters away.

## **Public Transport**

Metro to: All metro lines stop at Hakaniemi

station. From City Centre take metro heading to Mellunmäki or Vuosaari. From Myllypuro take metro heading to

Ruoholahti.

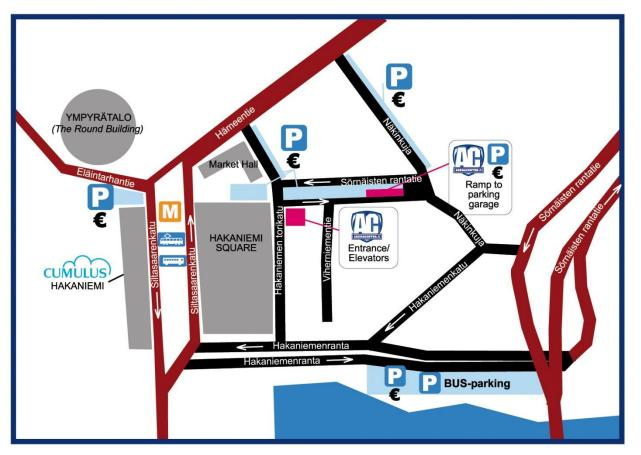
Metro from: To City Centre take metro heading to

Ruoholahti. To Myllypuro take metro

heading to Mellunmäki.

Bus: Nearest bus stop is located less than

100 meters away from the Arena. All buses from Hakaniemi go to City Centre.



## **Parking**

Arena has a parking garage, entrance at Sörnäisten rantatie. The parking ramp goes underground and there are 75 parking places. Bus parking is located along Hakaniemenranta.

This map is not an official guideline, so always check the traffic signs and park within the regulations.



## Arena Center, Ruskeasuo

Address: Nauvontie 3, 00280 Helsinki Tel. 020 710 9903

#### Location

Arena is located at the big crossroad of Mannerheimintie and Hakamäentie, next to the Helsinki City bus depot.

## **Public transportation**

Bus to: From the City Centre you can take any bus that goes

to the end of Mannerheimintie.

Bus from: All buses from Mannerheimintie towards centre go

to City Centre.

Tram to: From the City Centre the tram nr. 10 towards Pikku-

Huopalahti goes along Mannerheimintie and takes you to Korppaanmäentie stop, which is about 100

meters away from Arena.

Tram from: Tram nr. 10 to Kirurgi takes you to City Centre

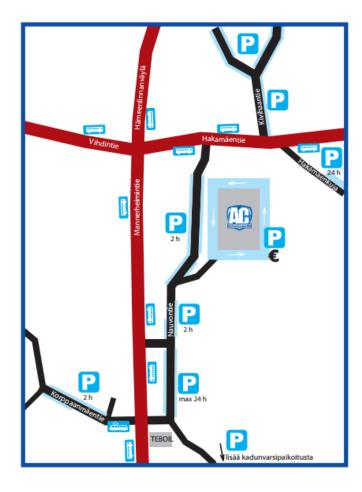
(Lasipalatsi). Trip to city centre and nearest metro

station takes about 15 minutes.

# **Parking**

There is a paid parking area next to the Arena. Free parking is found alond Nauvontie (in Ruskeasuo area) and along Kivihaantie (in Kivihaka area) across Hakamäentie.

The map is not an official guideline, so always check the traffic signs and park within the regulations.



# **Esport Arena, Tapiola**

Koivu-Mankkaan tie 3, 02200 Espoo puh. (09) 5024 7070

#### Location

Arena is in its own building in Tapiola Sports park, Espoo. Arena is located near to the Urheilupuisto -metrostop.

## **Public Transportation**

Metro: With metro you can get from Rautatientori to

Urheilupuisto -metrostop. It takes 16 minutes to get from Rautatientori to Urheilupuisto. From metro entrance to the Arena is 400m, but you can see the

Arena from the metro entrance.

Take metro heading to Tapiola or Matinkylä. When

you come back to City Center, take metro to

Mellunmäki or Vuosaari.

# **Parking**

There is lot of parking space in the Tapiola Sports Park. You can park bus to the Metro Arenas parking lot.

Map is directional guidance. Always check the traffic signs.

Parking at one's own risk.

